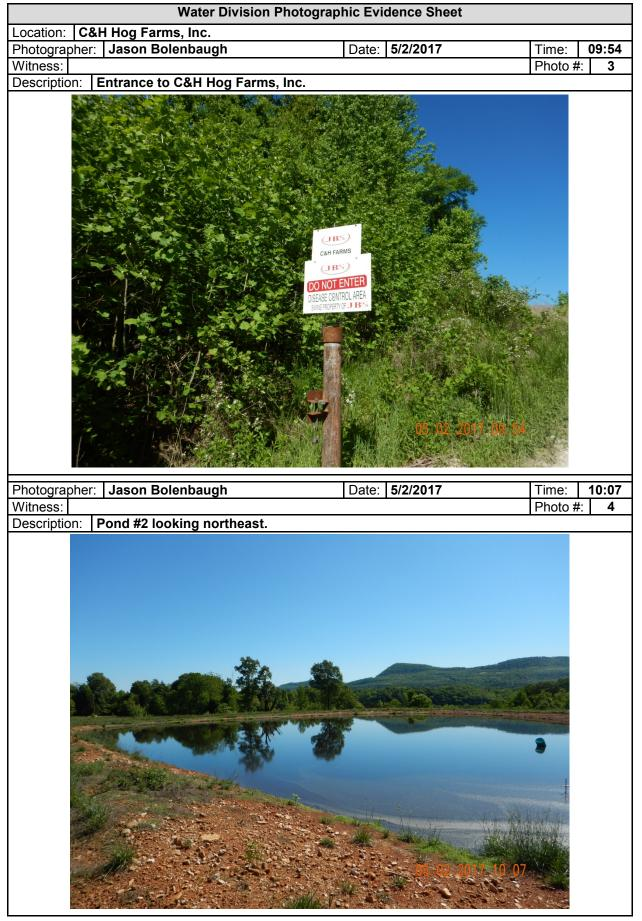

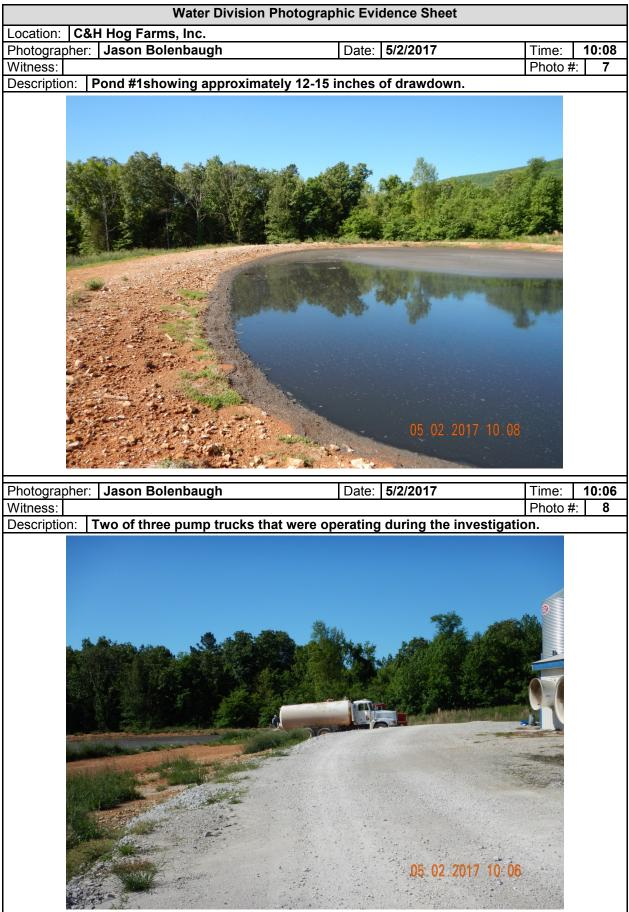
	WATER	DIVISION CO	OMPLAINT REP	ORT
ADEQ	AFIN: 51-00164		PERMIT #: ARG590001	
	COUNTY: 51 Nev	vton	PDS #: 022332	
A R K A N S A S Department of Environmental Quality		LAT: 35.924729 LO		
COMPLAINANT NAME:		ischarge Site / Ge	eneral Area / 🔀 Entrance	<u>}</u>
Brian Thompson		C&H Hog Farms, I	ıc.	
MAILING ADDRESS: 3428 E. Wyman Rd.		SITE ADDRESS:		
CITY, STATE, ZIP:				
Fayetteville AR 72701 PHONE & EXT: / FAX:		HC 72, Box 2 CITY, STATE, ZIP:		
/ EMAIL:		Vendor AR 72683 PHONE & EXT: / FAX:		
thompsonaddc@gmail.com				
RESPONSE REQUESTED BY COMPLAINANT: Yes		EMAIL:		
		ADEQ = ADEQ Personnel   EM	L = E-Mail   FAX = Fax   LTR = Letter	
HOW WAS COMPLAINT RECEIVED B PERSON RECEIVING REPORT:			DN = Telephone   WEB = ADEQ Website	DATE:
Jason Bolenbaugh	4/30/2017			
MEDIA SUPERVISOR REFERRAL:	DATE:	83321 Jason Boler		DATE: <b>4/30/2017</b>
D	ETAILED DESCRIF	TION OF COMPLAIN	Т	
This is not so much a complaint as a If the ponds are overtopped, erosion better to catch it early on. If you wou	could cause a fail	ure of the containme	nt berms. If there is a p	roblem, it is
		LOCATION		·
The above referenced coordinates a	e to the entrance	of the site.		
PREVIOUS COMPLAINTS: Yes DATE	E(S):			
	FOLLOW-UP	ON COMPLAINT		
NUMBER OF SITE VISITS: 1 DATES:	FIRST 5/2/2017 SE	COND THIRD		
PHOTOS TAKEN: Yes DISCHA	RGE TO WATER C	OF THE STATE: No	SAMPLES COLLECT	ED: No
NAME OF WATERBODY:		-		
FAYETTEVILLE SHALE RELATED: No	)	FAYETTEVILLE SH	IALE VIOLATIONS: No	
		& ACTION TAKEN		
On May 2, 2017 I conducted an invest During the investigation water condit observed. Water conditions were class facility. I walked around each waster evidence wastewater had discharged pump trucks were removing wastewa applying the wastewater onto Field 1 dropped 12-15 inches due to pumpin point but was approximately 3-6 inch Henson on May 10, 2017 he indicated Mark and will submit photodocumen	tions at Big Creek ear and had no evi- water pond and did from either pond ater from Pond 1 a 5. From residue for g activities. Pond hes above the Mus d Pond 2 is now ap	and the unnamed tri dence of receiving a rectly below to a mor , or that the ponds we nd according to Mr. I ormed on the inside 2 had approximately t Pumpdown Mark. I oproximately 12-18 in	butary leading to Big Cro discharge of wastewater intoring station. There we ere leaking or compromi Henson, the trucks were of Pond 1 the pond level 2-3 feet of freeboard at n a telephone conversat ches below the Must Pu	eek were r from the vas no ised. Three land had the lowest ion with Mr.
REFERRED: No TO WHOM: N/	Α		DATE REFERRED:	

RESPONSE TRACKING			
RESPONSE REQUESTED: Yes	RESPONSE PROVIDED: Yes	RESPONSE PROVIDED DATE: 5/11/2017	
BY WHOM?(ID and Name): ASSIGNED TO? (ID and Name):			
RESPONSE COMMENT:			
INSPECTOR: Click text to left to add signature **TYPE INSPECTOR'S NAME HERE**			DATE:
SUPERVISOR: Jason Bolenbaugh			DATE: <b>5/10/2017</b>

Water Division Photographic Evidence Sheet				
Location: C&H Hog Farms, Inc.				
Photographer: Jason Bolenbaugh	Date: 5/2/2017	Time: 09:48		
Witness:	O.D. 54 bridge	Photo #: 1		
Description: Big Creek looking downstream at the	C.R. 54 bridge.	2.		
	05 02 2017 09 4			
Photographer: Jason Bolenbaugh	Date: 5/2/2017	Time: <b>10:37</b>		
Witness:		Photo #: 2		
Description: View of the creek across the road from	n the monitoring station locat			
and -93.070817. This creek discharges				







Complaint Report:	C&H Hog Farms, Inc., AFIN:	51-00164, Permit #:	ARG590001
-------------------	----------------------------	---------------------	-----------

	Water Division Photographic Evidence Sheet				
Location: C	&H Hog Farms, Inc.				
Photographe		Date:	5/2/2017	Time:	10:07
Witness:				Photo #	: 9
Description:	Must Pumpdown Level in Pond #2. A Pumpdown mark.	pproxim	ately 3-6 inches above	Must	
		ļ.	05.02.2017 10.07		