

January 28, 2014

Mr. Jason Henson, Owner C&H Hog Farms HC 72 Box 10 Mount Judea, AR 72655

RE: Compliance Inspection/Complain Investigation AFIN: 51-00164 Permit No.: ARG590001

Dear Mr. Henson:

On January 23, 2014 I performed a compliance inspection of the above referenced facility in accordance with the provisions of the Arkansas Water and Air Pollution Control Act, and the regulations promulgated thereunder. Additionally as part of the inspection I reviewed application field 17 in response to a complaint the Department received on January 16, 2014. A copy of the inspection and complaint reports are enclosed for your records.

Please refer to the "Summary of Findings" section of the attached inspection report and provide a written response for each violation that was noted. This response should be mailed to the attention of the Water Division Inspection Branch at the address at the bottom of this letter or e-mailed to <u>Water-Inspection-Report@adeq.state.ar.us</u>. This response should contain documentation describing the course of action taken to correct each item noted. This corrective action should be completed as soon as possible, and the written response with all necessary documentation (i.e. photos) is due by February 11, 2014.

If I can be of any assistance, please contact me at bolenbaugh@adeq.state.ar.us or 501-682-0659.

Sincerely,

Jan Relation

Jason Bolenbaugh Inspection Branch Manager Water Division

ADEQ	WATER	<b>DIVISION I</b>	NSF	PECT	<b>ION REF</b>	PORT
ADEU	AFIN: 51-00164		PERM	/IT #: <b>AI</b>	RG590001	
	COUNTY: 51 Newto	on	PDS	#: 07575	2	MEDIA: WN
ARKANSAS	GPS LOCATION: L				·	
Department of Environmental Quality		General Area				Point
FACILITY INFORMAT	ION				FORMATION	
NAME: C&H Hog Farms		DATE(S):	-	/2014		
LOCATION:		ENTRY TIME:		):45		
		EXIT TIME:		B:15		
CITY: Mount Judea, AR		INSPECTION T				on
RESPONSIBLE OFFIC		INSPECTOR ID				
CONTACTED DURING INSPECTION	Yes	FACILITY TYPE				
NAME: Jason Henson		PERMIT EFFEC	TIVE I	DATE: <b>8</b>	3/2012	
TITLE: Owner		PERMIT EXPIRA	ATION	DATE: '	10/31/2016	
COMPANY: C&H Hog Farms		FACILITY EVAL	UATIC	N RATI	NG: <b>N</b>	
MAILING HC 72 Box 10		FAYETTEVILLE	SHAL	E RELA	TED: N	
ADDRESS:		FAYETTEVILLE				
CITY, STATE, ZIP: Mount Judea, AR	72655		-	-	RTICIPANTS	
PHONE & EXT:		NAME/TITLE/PH	-		-	
FAX:		Jason Bolenba	ugh/In	spectio	n Branch Ma	nager/501-
EMAIL:		682-0659				
OTHER:		John Bailey/Pe				-682-0629
		Jason Henson/	C&HF	log Farn	ns Owner	
(S=S	AREA EVA atisfactory, M=Marginal, U=Unsat	LUATIONS isfactory, N=Not Applicable	/Evaluated	)		
S PERMIT	N FLOW MEASUR	REMENT	N	STORI	MWATER	
S RECORDS/REPORTS	N LABORATORY		S		TY SITE REV	/IEW
M OPERATION & MAINTENANCE	N EFFLUENT/REG	CEIVING WATER	Ν	SELF-I	MONITORING	B PROGRAM
N SAMPLING	S SLUDGE HAND	LING/DISPOSAL	Ν	PRETE	REATMENT	
** OTHER:				•		

#### SUMMARY OF FINDINGS

### THE ITEMS REFERENCED BELOW IN THIS SECTION REQUIRE A WRITTEN RESPONSE

The holding pond embankments were not stabilized and erosion rills were found within the inside banks of the holding ponds. Stabilization of the embankments needs to occur to 1) prevent sediment from entering the holding ponds which may decrease the capacity of the holding ponds, and 2) ensure the integrity of the holding ponds are maintained. Please see Photographs 1 and 2.

The maps in the Nutrient Management Plan (NMP) do not correctly identify the land application areas. Specifically, there are sections of Fields 12 and 16 that are identified as application areas; however, land use contracts are not available. You did indicate you were aware of the errors and were in the process of generating new land application maps, and those sites were not being applied to. Please provide those updated maps or a date when those will be completed in your response.

Your NMP indicates there are 630.7 available acres to land apply to. However, that includes Field 5 that was previously mentioned in the June 23, 2013 inspection report and has been removed as an application field, as well as Fields 12 and 16 which must be revised. Please revise the NMP to reflect the total acres available for application. The highlighted areas in the attached site maps indicate the approximate areas that are outlined in your NMP as application sites but are ones you do not possess land use contract for.

At the time of the inspection you could not verify the exact number of swine on site that were above 55 lbs. and below 55 lbs. On January 27, 2014 you confirmed there were 2,499 sows (> 55 lbs.) and 700 nursery pigs (< 55 lbs.) on site. Your NMP states there will be no more than 2,500 swine (> 55 lbs.) and 4,000 swine (< 55 lbs.) on site. Please ensure you are maintaining an actual head count at all times so you do not exceed the given number of swine.

### GENERAL COMMENTS

THE GENERAL COMMENTS SECTION DOES NOT REQUIRE A RESPONSE

As a reminder, per Part 3.2.4 of your permit your annual report is due to the Department by January 31, 2014.

Per Section B.3.c.4 of your NMP, soil samples for Nitrate-N and Phosphorus shall be taken no less than annually. This differs from Part 4.2.1.3 of your permit. Please ensure you continue to abide by the requirement of your NMP.

At the time you indicated land application is only occurring by use of the vac tanker which coincides with your application records. Per Section M of your NMP, please ensure you only use a vac tanker on fields 1-4 and 10-17, and only use the pipeline/sprinkler system on Fields 5-9. Your NMP will need to be revised if you wish to use both practices to apply on a given field.

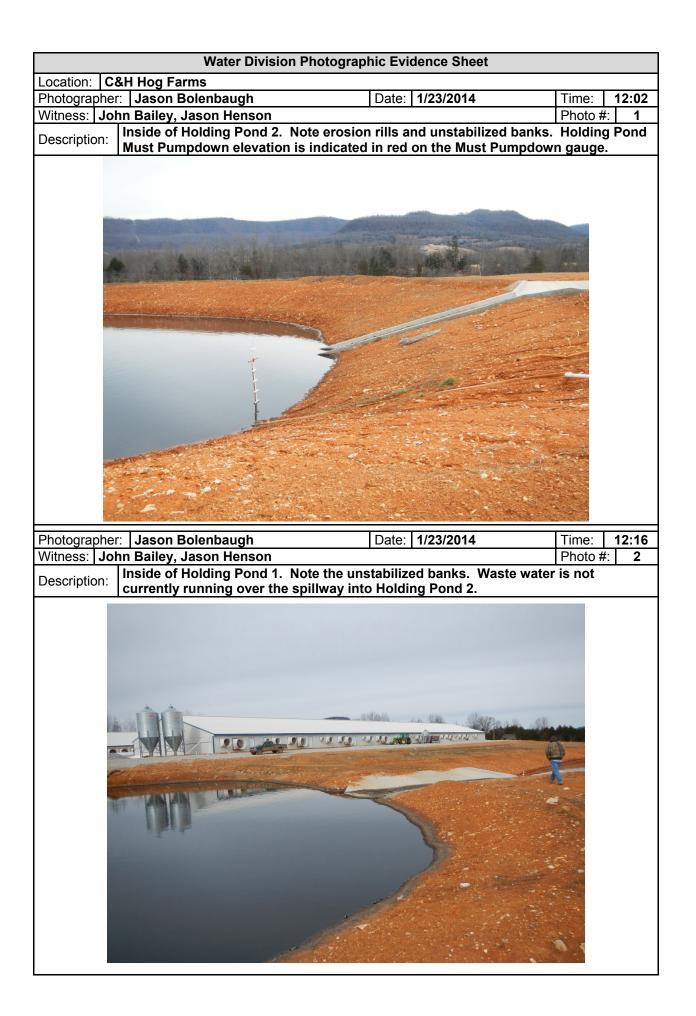
A review of your application records indicated a rating of "Fair" for Field 17. When asked, you indicated the field was a "little soft" and this was noticed once you began applying and ruts from the equipment formed. However, you indicated you took appropriate action and immediately ceased application. Please see Photograph 3.

The Holding Pond Level was below Must Pumpdown elevation. The level of Holding Pond 1 was low enough so that waste was not flowing over the spillway.

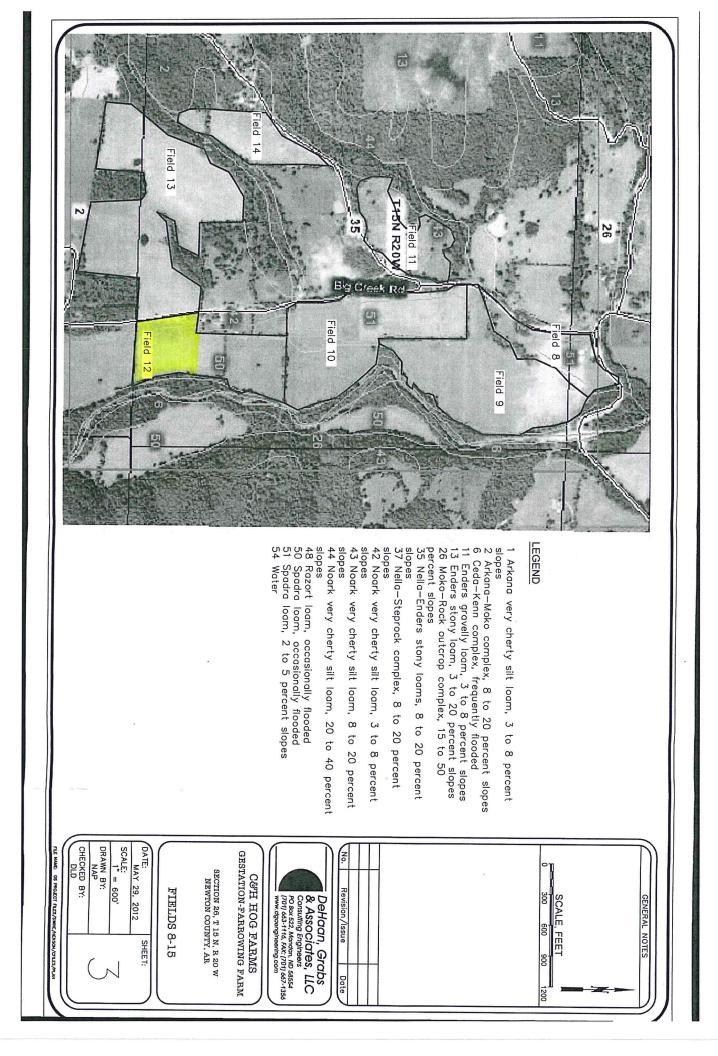
Mortalities are promptly disposed of in the two incinerators that are on site. Please see Photograph 4.

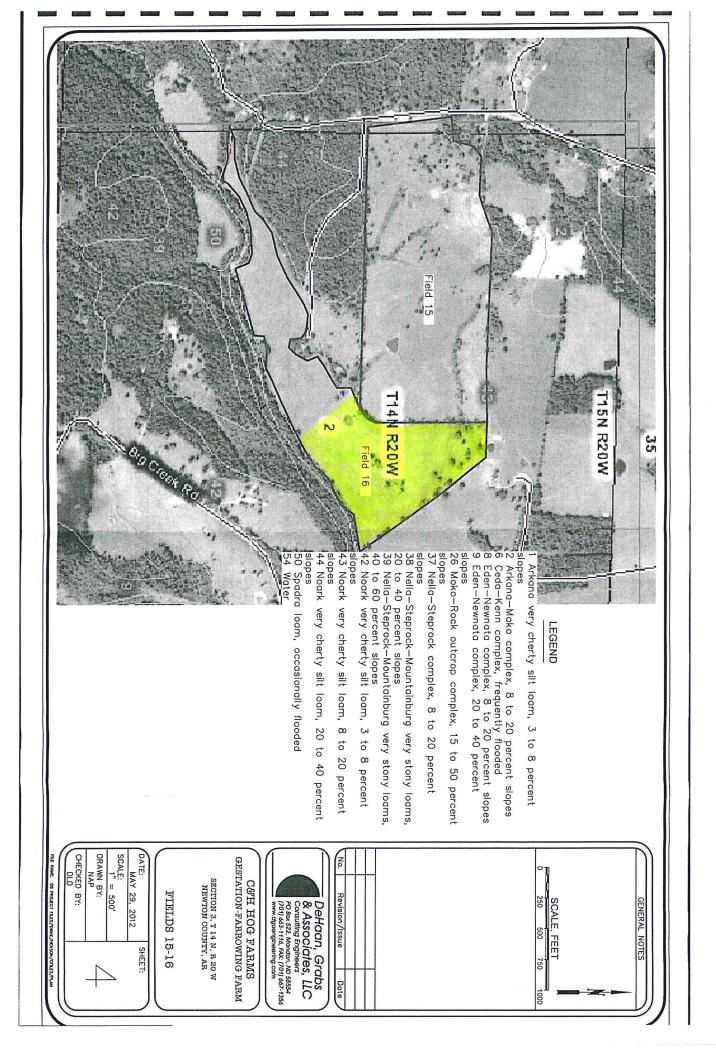
At the time of the investigation we did not note any violations pertaining to your application practices. You indicated you have implemented more stringent buffer and setback requirements than are documented in the permit.

an Relation	
INSPECTOR'S SIGNATURE: Jason Bolenbaugh	DATE: 1/28/2014
SUPERVISOR'S SIGNATURE: Click text to left to add signature	DATE:









# CAFO Inspection Record C & H Hog Farms, Inc. HC 72 Box 2

Vendor, AR 72683

	Check mark signif					DI, AR 72000		Month Ja	'n	Year 14
	Check mark signi			Weekly	Inspections		Weekly (ft below pump	Reading		
Day	Daily Water Line Checks	Daily Rainfall Amount	Diversions	Ponds (Banks, Liners, Vegetative Growth)	Wastewater Sys Risers & Pipes	Fences & Signs	Pond 1	Pond 2	Inspection Performed By	Corrective Action (action taken, date repaired. & initials)
1		_ <i>O</i>	V.	1	/	$ \nu $	Full	5#	JH	
2	V	.4	1	$\checkmark$	V	V	11	11	JH	
3	V	12	V			V	i `	()	JH	
4	i	.0		~			i c	64	Jit	
5	V	<i>.</i> 0	$\checkmark$	$\checkmark$			i t	11	JH	
6	~	· 0	$\checkmark$	$\checkmark$	/	$\checkmark$	11	10	JH	
7		02	$\checkmark$	V	V	~	11	11	JH	
8	V	<u>e l</u>	$\checkmark$	$\vee$	V .	1	e (	11	JH	
9	.,,,,,,,,,,,,,,,,,,,,,,,,,,,,,,,,,,,,,,	<b>4</b> O	$V_{i}$	$\checkmark$	~	$\checkmark$	1 (	1.4	JH	
10	V	2.0	V			$\nu$	()	11	JIF	
11	V	,0	V	$\mathcal{V}$	V	$\mathcal{V}$	)(	10	S14	
12	V	10	$\checkmark$	$\checkmark$	V	V	((	10	JH	
13	V	( ()	V	$\checkmark$	$\checkmark$	V	( (	(7	TH	
14	V	. 0	V			/		4 FT	RC	
15	V	, O	V	V	~	~	V	UFT	Re	
16	V	- 0	V		r	<i>S</i>	V	4Ft	RC	
17	<i>L</i> ~	< Ö	<i>(</i>	V	V	1	·/	HFA	RC	
18		<u>د ک</u>	v	V	V	V	ν	x 1	JH	
19		,0	V		/		1	i l	-7H	
20		<u>, 0</u>	V	~		· 1	i	11	子用	
21		( 7)	V	V	V	V	$\bigvee_{i}$	( \	7 H	
22	V	<u></u> 0	V		$\checkmark$	×	V	1.5	JH	
23		6,	V			$\checkmark$	V	e (	丁11	
24										
25										
26										
27										
28										
29										
30										
31										

	1/19/2014 3 59 SSW 8	1/16/2014 17 51 NW 16	1/16/2014 15 51 NW 16	12/31/2013 15 52 S AT 4	12/30/2013 15 40 SW AT 7	12/27/2013 15 45 E AT 4	DATE FIELD TEMP WIND/DIF
66 NNW 6 6 36,000 MIXED				6 24,000 MIXED	7		/DIR HOUR'S GAL CROP
6 36,000 MIXED HONEYWAGON	HONEYWAGON	HONEYWAGON	HONEYWAGON	HONEYWAGON	HONEYWAGON	HONEYWAGON	METHOD
13	6	2	7	9	2	щ	TOTAL ACRES
DRY	DRY	Fair	DRY	DRY	DRY	DRY	CONDITION OF FIELD
G00D	G00D	GOOD	GOOD	GOOD	GOOD	GOOD	EQUIPMENT CON
GOOD	GOOD	GOOD	GOOD	GOOD	GOOD	GOOD	POND LINER


## Bolenbaugh, Jason

From: Sent: To: Subject: C H Hog Farms, Inc. <chhogfarmsinc@yahoo.com> Monday, January 27, 2014 10:00 AM Bolenbaugh, Jason; david\_brown@cargill.com Number as of 1-27-14

Jason,

as of 1-27-14 we have 2499 sows and 700 Nursery pigs

	WATER	DIVIS	ION CO	MPLAINT	<b>REP</b>	ORT
ADEQ	AFIN: 51-00164		P	ERMIT #: ARG	590001	
	COUNTY: 51 New	ton	P	DS #: 016579		
A R K A N S A S Department of Environmental Quality	GPS LOCATION:		LONG: ite / 🗌 Gene	eral Area / 🗌	Entrance	1
COMPLAINANT NAME:		COMPL	AINT AGAINS	GT: <b>C&amp;H Hog F</b>	arms	
RESPONSE REQUESTED BY COMPL	_AINANT: <b>No</b>	SITE A	DRESS:			
MAILING ADDRESS:		MAILIN ADDRE	G <b>HC 72 PC</b> SS:	) Box 10		
CITY, STATE, ZIP:		CITY, S	TATE, ZIP: <b>M</b>	ount Judea AF	R 72655	
PHONE & EXT: FAX:		PHONE	& EXT:	FAX:		
EMAIL:		EMAIL:				
HOW WAS COMPLAINT RECEIVED B	BY ADEQ: PHON	ADEQ = ADE PERS = Pers	Q Personnel   EML = onal Contact   PHON	E-Mail   FAX = Fax   L = Telephone   WEB = A	TR = Letter DEQ Website	
PERSON RECEIVING REPORT:	DATE:		VISOR REFE			DATE:
Tony Morris	10/14/2013	DEOEN			,	
MEDIA SUPERVISOR REFERRAL:	DATE:		ason Bolenb	TOR: (ID & Nar	me)	DATE: 10/14/2013
D	ETAILED DESCRIP			adgii		10/14/2010
error and they were going to submit going to apply on the area belonging		t.				,
		LOCATIO	DN			
Application Field 12 as identified in t PREVIOUS COMPLAINTS: *** DATE(						
PREVIOUS COMPLAINTS. DATE(	5). FOLLOW-UP C					
NUMBER OF SITE VISITS: 1 DATES:			THIRD			
	RGE TO WATER OF			SAMPLES C		D. No
NAME OF WATERBODY: N/A				0, 101 220 0	OLLEON	_D. 110
FAYETTEVILLE SHALE RELATED: No	)	FAYET	EVILLE SHA	LE VIOLATION	IS: No	
	INVESTIGATION					
Spoke with permittee and he will sub						
REFERRED: No TO WHOM: N/				DATE REFERF	RED:	
	RESPONSE	TRACKI	NG			
RESPONSE REQUESTED: No RE	SPONSE PROVIDE	): <b>***</b>	RESPONSE	PROVIDED D	ATE:	
BY WHOM?(ID and Name):		ASSIGN	IED TO? (ID a	and Name):		
RESPONSE COMMENT:						
INSPECTOR:	Jason Bolenbaugh				DATE: 1	/27/2014
SUPERVISOR: Click text to left to add sign	ature		SOR'S NAME	HFRF*	DATE:	
Revised: 5/13/2013	11663					



	WATER	<b>DIVISION CC</b>	MPLAINT	REP	ORT
	AFIN: 51-00164		PERMIT #: <b>ARG</b>	590001	
	COUNTY: 51 New	vton	PDS #: 016580		
A R K A N S A S Department of Environmental Quality	GPS LOCATION:	LAT: LONG: scharge Site /	neral Area / 🗌	Entrance	•
COMPLAINANT NAME:		COMPLAINT AGAIN	ST: C&H Hog F	arms	
RESPONSE REQUESTED BY COMPL	AINANT: <b>No</b>	SITE ADDRESS:			
MAILING ADDRESS:		MAILING HC 72 P ADDRESS:	O Box 10		
CITY, STATE, ZIP:		CITY, STATE, ZIP: N	/Iount Judea AF	R 72655	
PHONE & EXT: FAX:		PHONE & EXT:	FAX:		
EMAIL:		EMAIL:			
HOW WAS COMPLAINT RECEIVED B	Y ADEQ: EML	ADEQ = ADEQ Personnel   EML PERS = Personal Contact   PHO	= E-Mail   FAX = Fax   L N = Telephone   WEB = A	TR = Letter DEQ Website	
PERSON RECEIVING REPORT:	DATE:	SUPERVISOR REFE			DATE:
Teresa Marks	1/16/2014	Ryan Benefield			1/16/2014
MEDIA SUPERVISOR REFERRAL:	DATE:	RECEIVING INSPEC		ne)	DATE: 1/16/2014
	ETAILED DESCRIP	TION OF COMPLAINT			1/10/2014
Please see attached email					
	DETAILED	LOCATION			
Application Field 17 as identified in t	he NMP.				
PREVIOUS COMPLAINTS: *** DATE(	S):				
	FOLLOW-UP (	ON COMPLAINT			
NUMBER OF SITE VISITS: 1 DATES:	FIRST 1/23/2014 S	ECOND THIRD			
PHOTOS TAKEN: Yes DISCHA	RGE TO WATER O	F THE STATE: No	SAMPLES CO	OLLECTI	ED: No
NAME OF WATERBODY: N/A			·		
FAYETTEVILLE SHALE RELATED: No		FAYETTEVILLE SH	ALE VIOLATION	S: <b>No</b>	
	INVESTIGATION	& ACTION TAKEN			
Application Field 17 was inspected o application sites and I could not asse permittee show they did apply to Fiel the field; however, the field was a litt application record has been attached	ess the validity of t d 17 on January 10 le soft and they co l to this report.	he complaint. Applic 6. The permittee indi	ation records p cated they mad application. A	e some copy of	by the passes in
REFERRED: No TO WHOM: N/			DATE REFERR	RED:	
		E TRACKING			
•	SPONSE PROVIDE		E PROVIDED D	ATE:	
BY WHOM?(ID and Name):		ASSIGNED TO? (ID	and Name):		
RESPONSE COMMENT:		•			
INSPECTOR:	Jason Bolenbaugh			DATE: 1	1/27/2014
SUPERVISOR: ←Click text to left to add signa	ture <b>*TYPE</b>	SUPERVISOR'S NAM	E HERE*	DATE:	
Revised: 5/13/2013					

Water Division Pho	tographic Evidence Sheet	
Location: C&H Hog Farms		
Photographer: Jason Bolenbaugh	Date: 1/23/2014	Time: 12:54
Witness: John Bailey, Jason Henson		Photo #: 1
Description: Application Field 17.		
	and the second sec	
AND THE REAL PROPERTY AND A DESCRIPTION OF A DESCRIPTION OF A DESCRIPTION OF A DESCRIPTIONO	V.	a de la company
and the second	the second of the second	
		and the second
and the second sec	and the second second	
the second s	and the second	a start and the
		and the second second
and the second		A SAME THE
		THE REAL
South States and the	ALL	
	Low And	
		State of the state
		A REAL PROPERTY AND

DATE	FIELD 1	FIELD TEMP WIND/DIR	HOUR'S GAL CROP	METHOD	TOTAL ACRES	CONDITION OF FIELD	EQUIPMENT CON
12/27/2013	15	45 E AT 4	1 3,000 MIXED	HONEYWAGON	دىر	DRY	GOOD
12/30/2013	15	40 SW AT 7	2 6,000 MIXED	HONEYWAGON	2	DRY	GOOD
12/31/2013	15	52 S AT 4	6 24,000 MIXED	HONEYWAGON	9	DRY	GOOD
1/16/2014	15	51 NW 16	5 18,000 MIXED	HONEYWAGON	7	DRY	GOOD
1/16/2014	17	51 NW 16	2 6,000 MIXED	HONEYWAGON	2	Fair	GOOD
1/19/2014	ω	59 SSM 8		HONEYWAGON	6	DRY	GOOD
1/20/2014	15	66 NNW 6	6 36,000 MIXED HONEYWAGON	HONEYWAGON	13	DRY	GOOD